Read Time in Space

Spatio-temporal Analysis with US and China Data

Shuming Bao, Ph.D. Director, China Data Institute

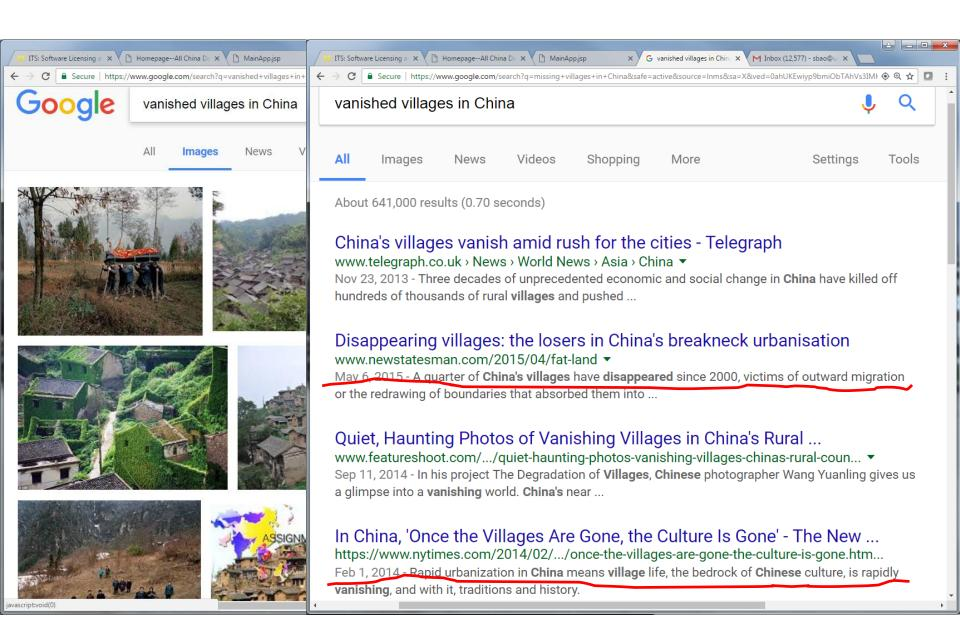
Time: the Most Challenge in Spatiotemporal Analysis

- □ Availability
- **□**Accessibility
- **□**Comparability

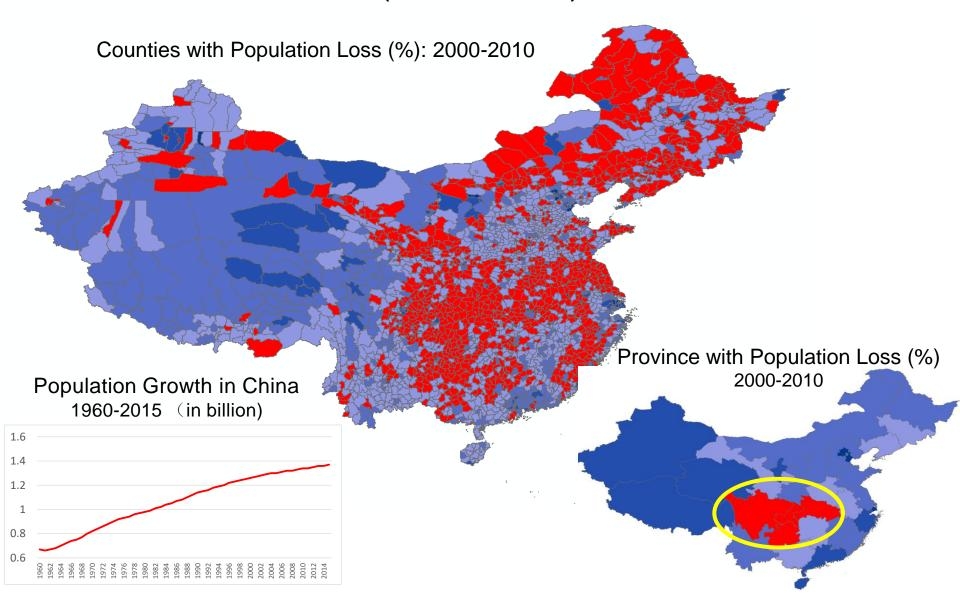
Case Study One

A Spatio-temporal Analysis of Population Landscape in China and US

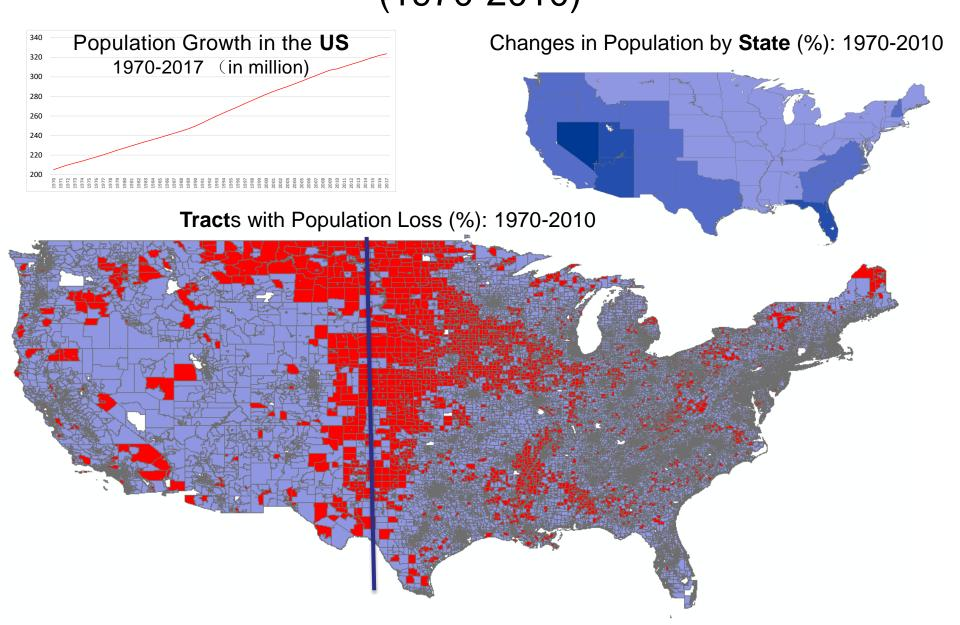
Vanishing Villages and Culture in China



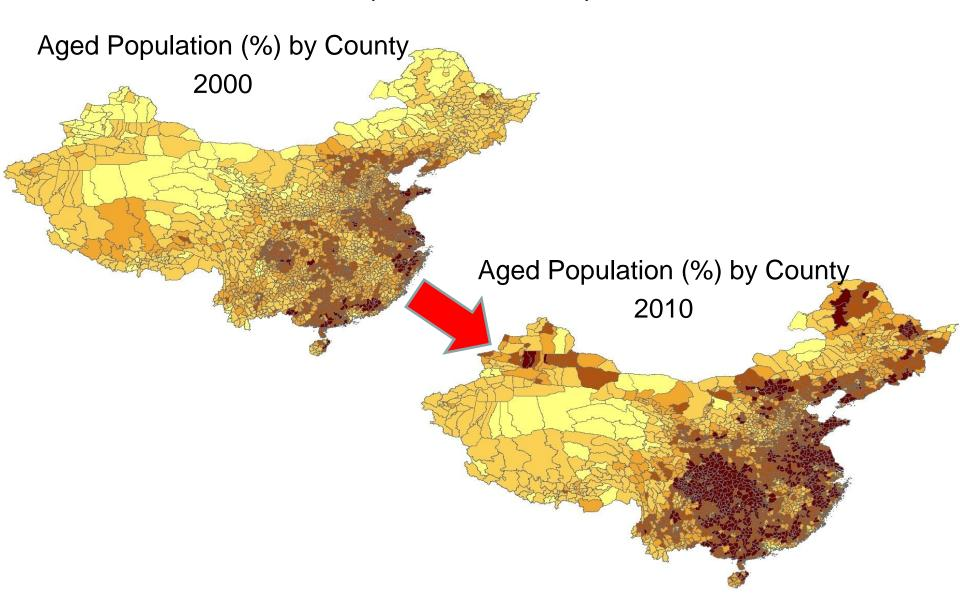
Counties with Population Loss (%) in China (2000-2010)



Tracts with Population Loss (%) in the US (1970-2010)



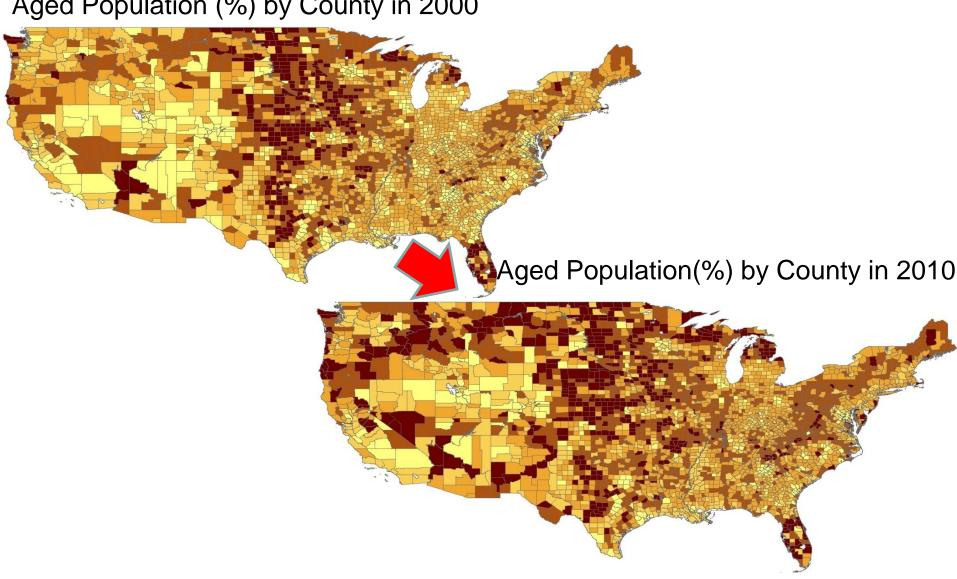
Counties with Aged Population (%) in China (2000 – 2010)



Counties with Aged Population (%) in the US

(2000 - 2010)

Aged Population (%) by County in 2000

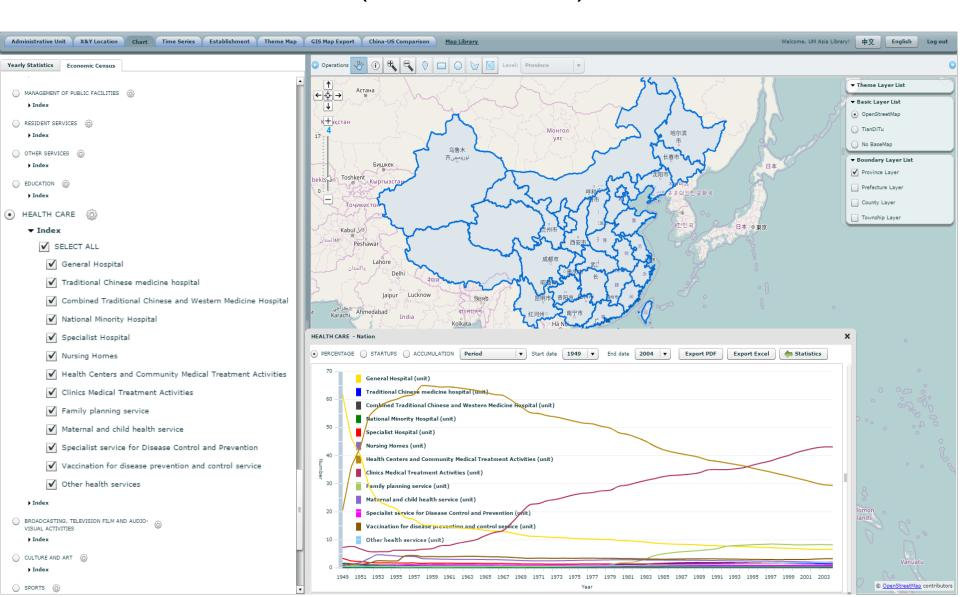


Case Study Two

A Spatio-temporal Analysis of Health Care

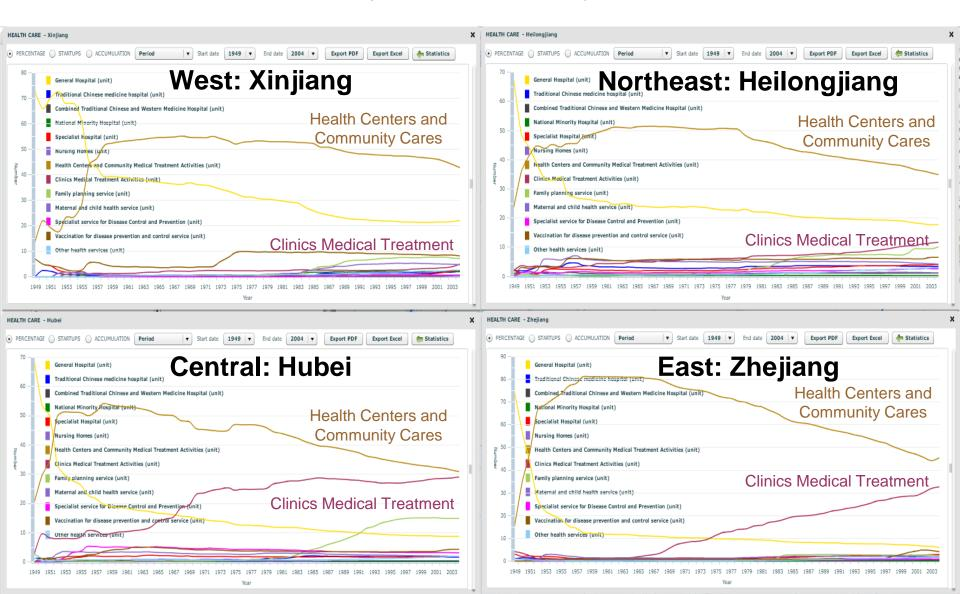
Changes in Health Care in China

(1949 - 2004)



Changes in Health Care by Region

(1949 - 2004)



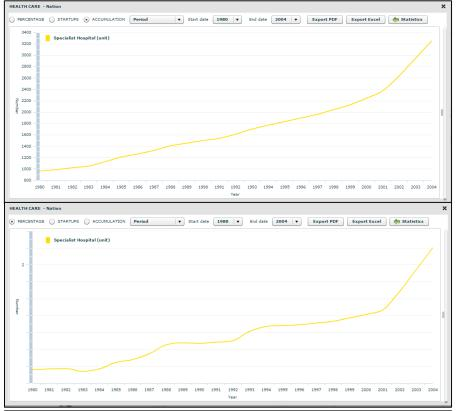
Changes in Special Hospitals

(1980 - 2004)

Accumulation

Percentage

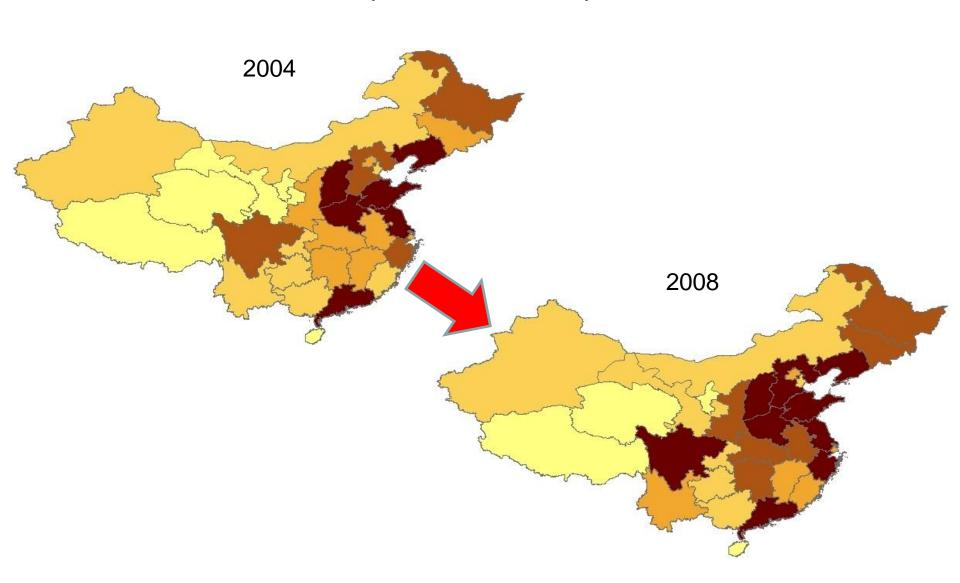
New Start Ups





Growth of Special Hospitals in China

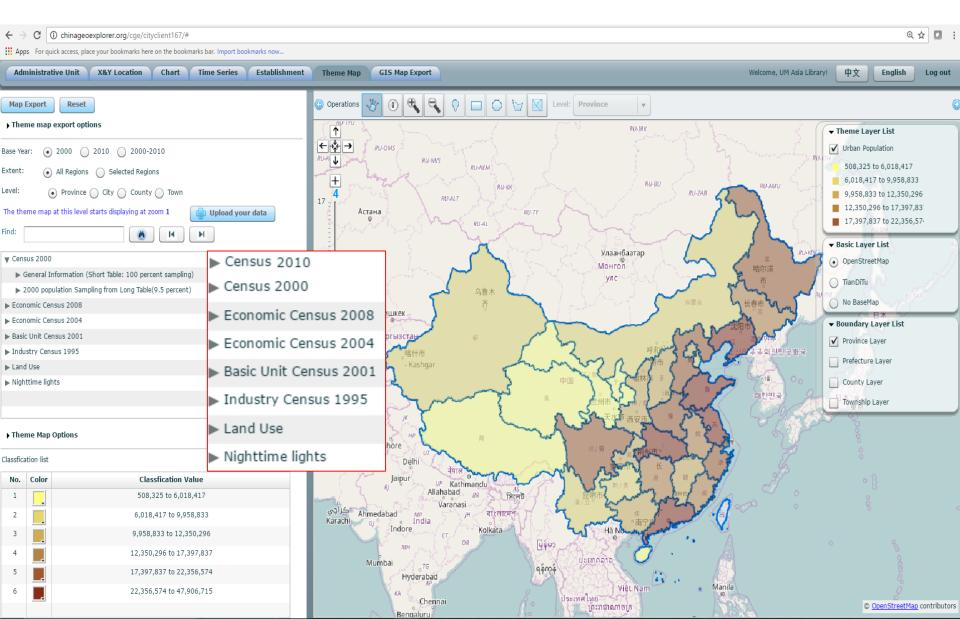
(2004 - 2008)



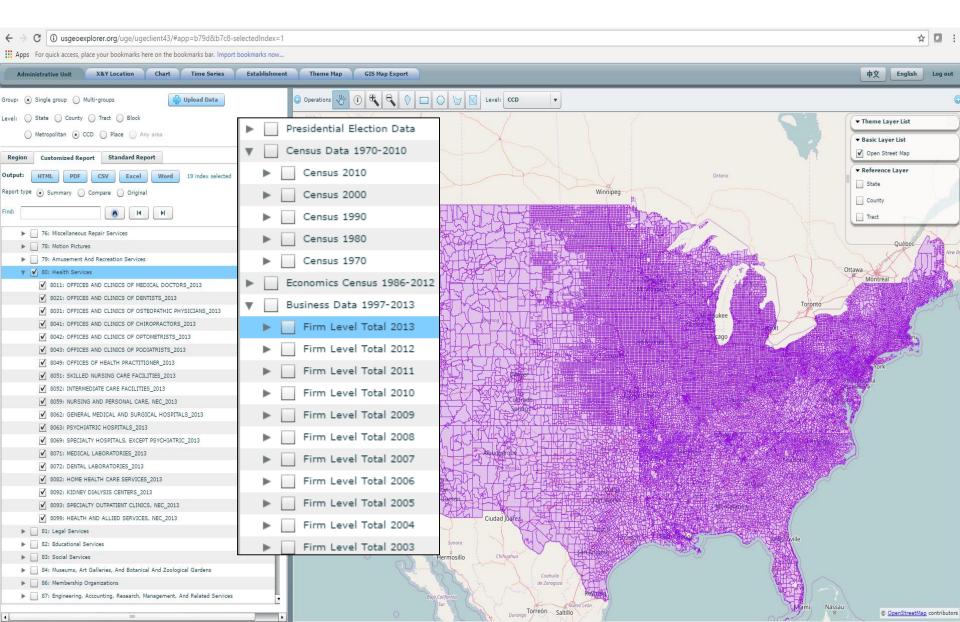
An Integration of Spatial and Temporal Data:

China Geo-Explorer US Geo-Explorer

China Geo-Explorer



US Geo-Explorer



Primary Functions

Data Selection

- By administrative units (province, city, county, township)
- By groups
- By location (X&Y) and spatial range (km or miles)
- By time-series statistics (province, city and county)
- By establishments (province, city, county and ZIP)

Reporting

- Summary report
- Comparison report
- Original data report

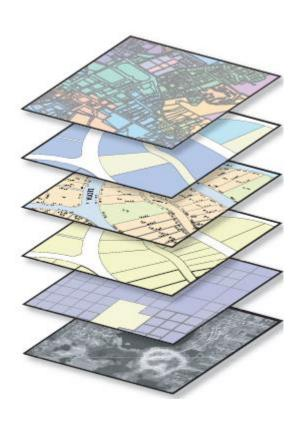
Export

- Data tables (Excel)
- Reports (Excel, Word, PDF)
- GIS maps (Shape)
- Maps (PDF)

Map Library with Metadata

- Pre-defined maps
- Easy links between maps of different spatial levels
- Easy links to related industries

Availability



Available Time Data in CGE

Government Statistics

- Provincial Statistics (1949-) Group:
- City Statistics (1996-)
- County Statistics (1997-)

Population Census

- Census 1953
- Census 1964
- Census 1982
- Census 1990
- Census 2000
- Census 2010

Economic Census

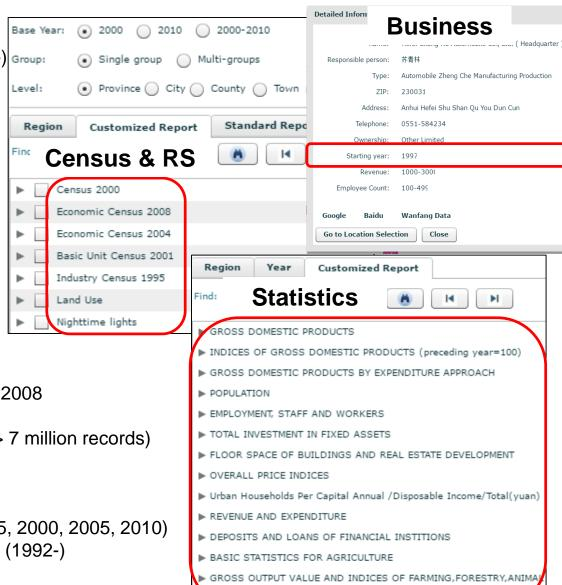
- Industrial Census 1995
- Basic Unit Census 2001
- o Economic Census 2004 & 2008

Business Data at Firm Level (> 7 million records)

Year of establishment

Remote Sensed Data

- Land Use data (1990, 1995, 2000, 2005, 2010)
- Yearly night-time light data (1992-)



RODUCTION CONDITION FOR AGRICULTURE

Prefecture Province

unty

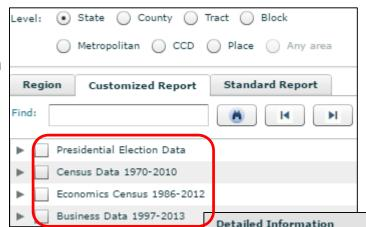
Township

₫

3q Km Grid

Available Time Data in UGE

- Presidential Election (1984-2016)
- Population Census
- Census 1970
- Census 1980
- Census 1990
- Census 2000
- Census 2010
- Economic Census (1986-)
- Business Data (1997-)
- Business Records at Firm Level
 (> 13 million records)
- Year recorded



Zip Code

Property	▲ Info
Address	PO BOX 18084
Co.Name	ALABAMA FIBROMYALGIA CTR
Contact	REGINA MC CLAIN
Employee Count	9
Employee Size	9
Fax	
Location	-86.586427 : 34.700901
Phone	2564288232
SIC Code	809974
SIC Description	SLEEP DISORDERS-DIAGNOSTIC/TRE
Sales Volume	1791
Starting Year	2009
State	AL
Туре	OFFICES OF PHYSICIANS EXCEPT ME

35804

Administrative Units => Report

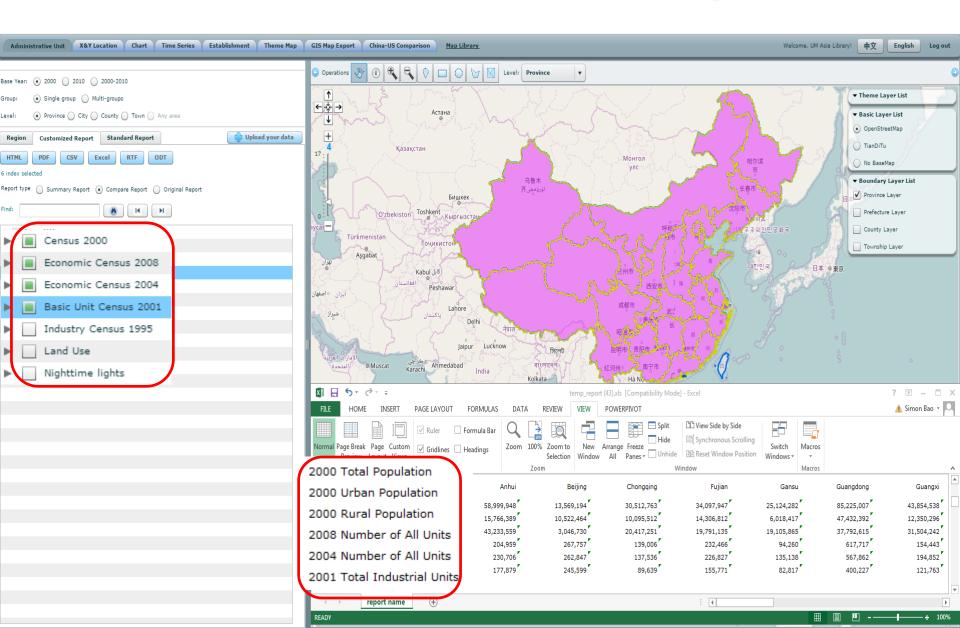
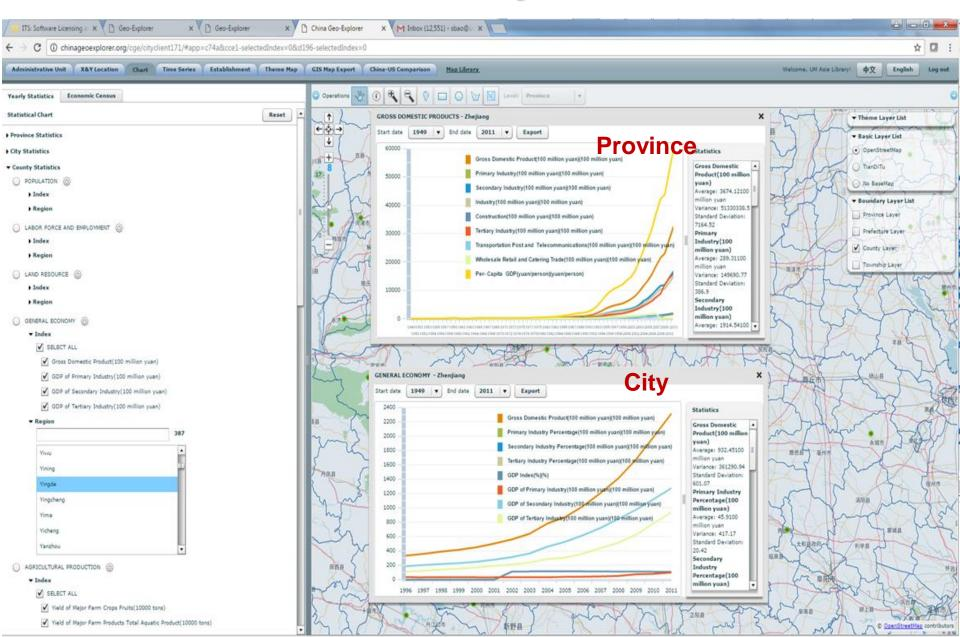



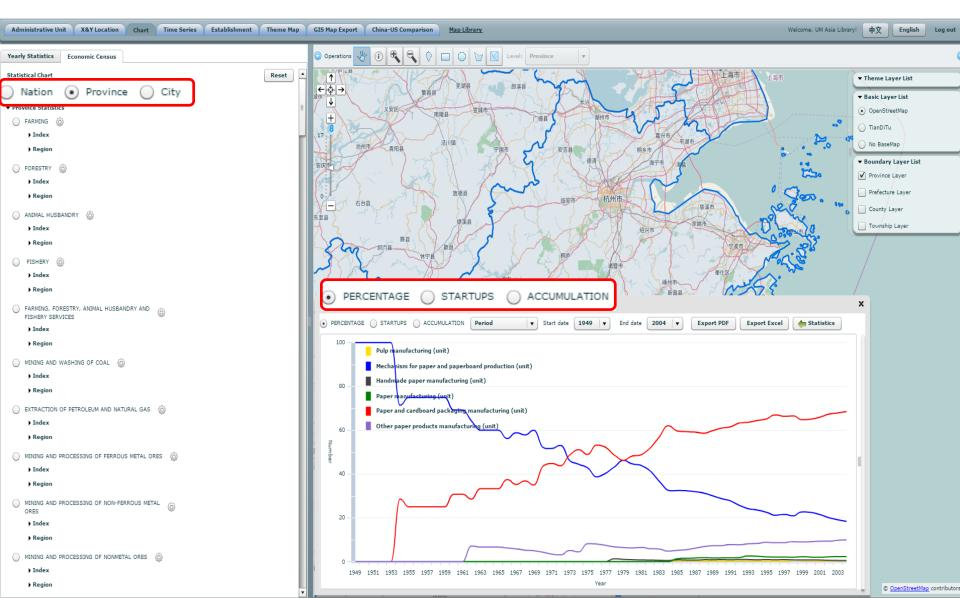
Chart => Yearly Statistics



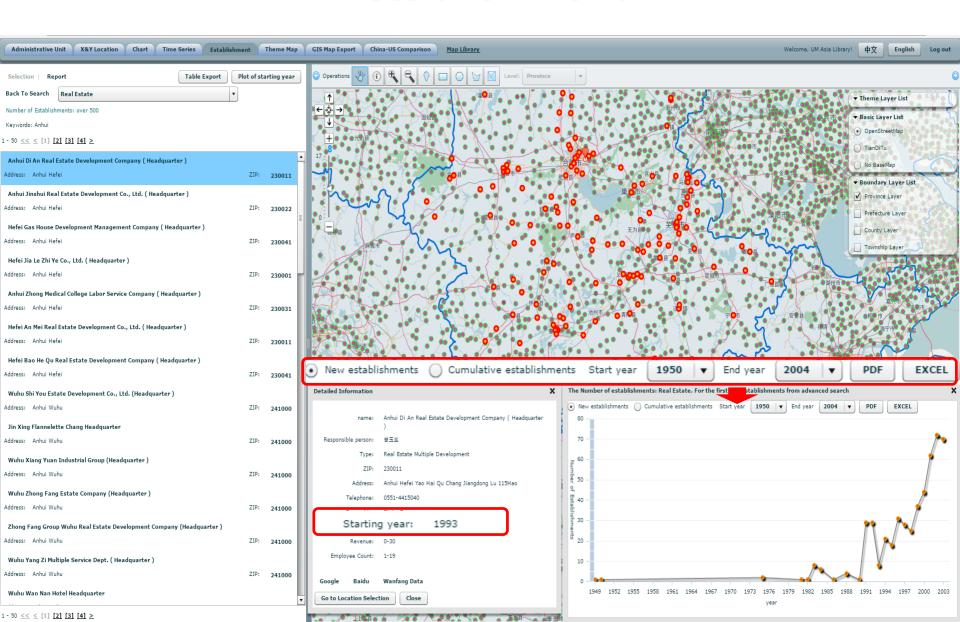
Accessibility



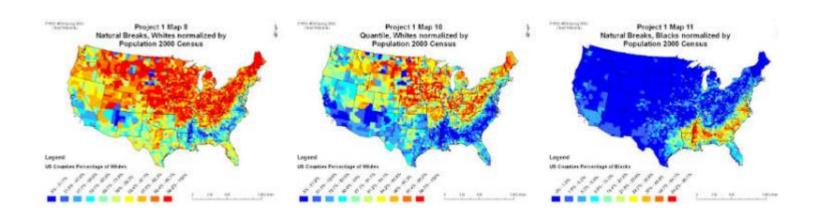
Charts => Economics Census



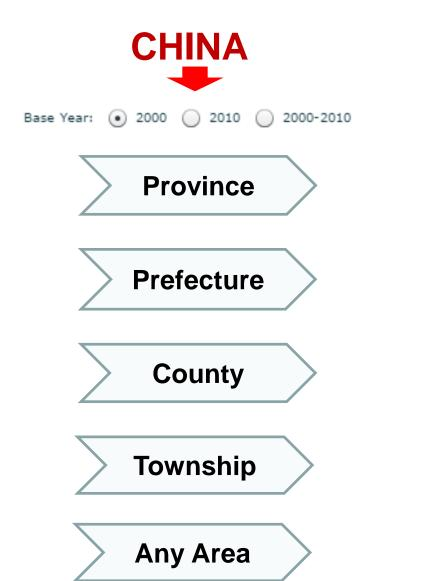
Establishment

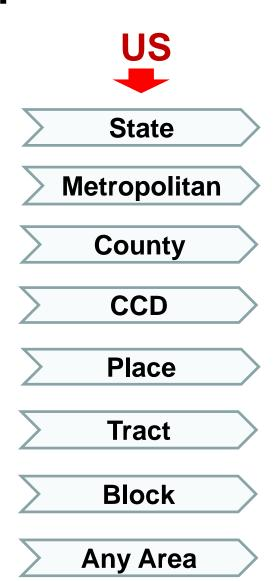


Comparability

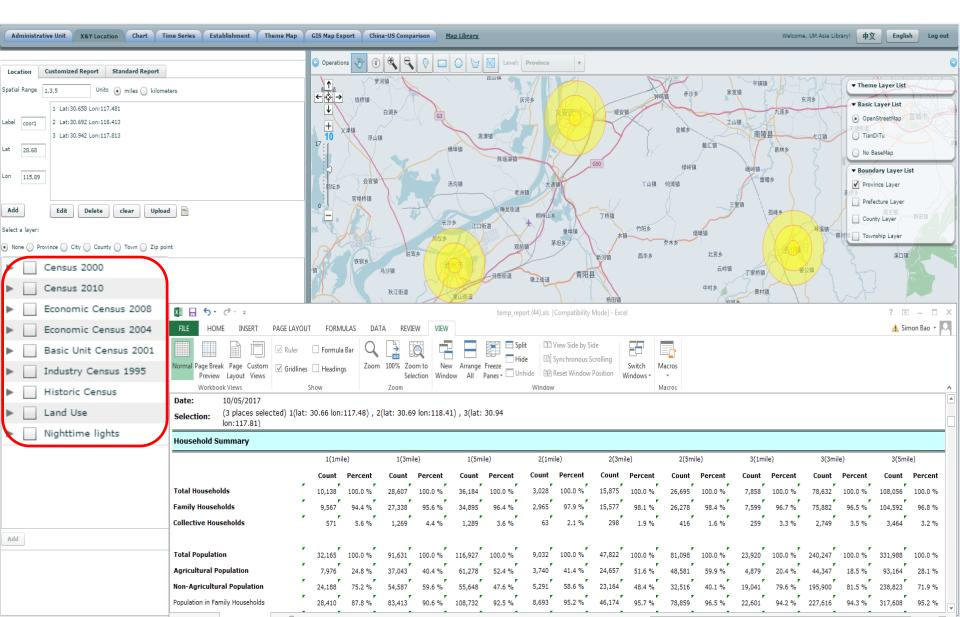


Base Maps

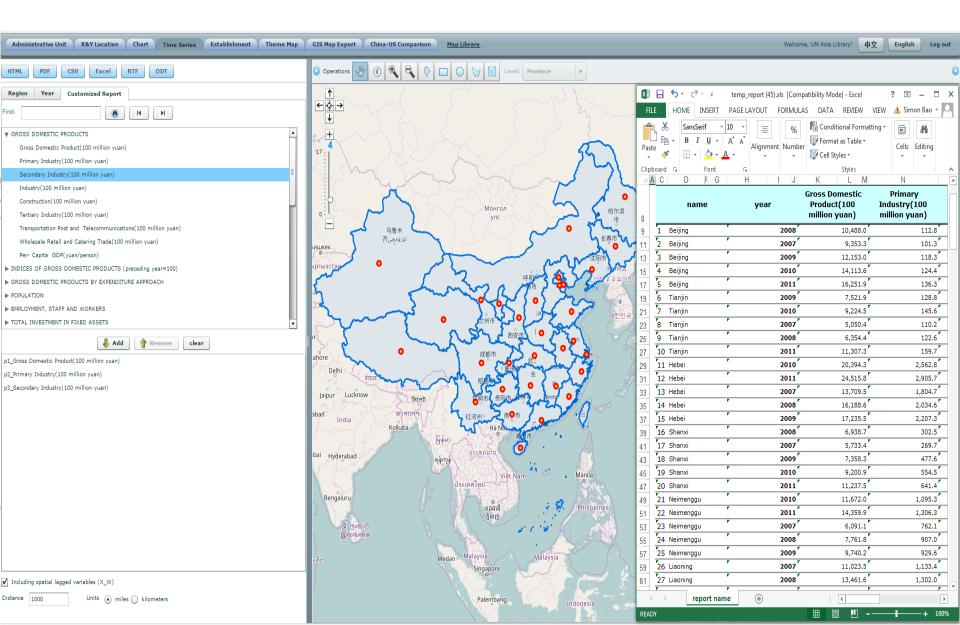




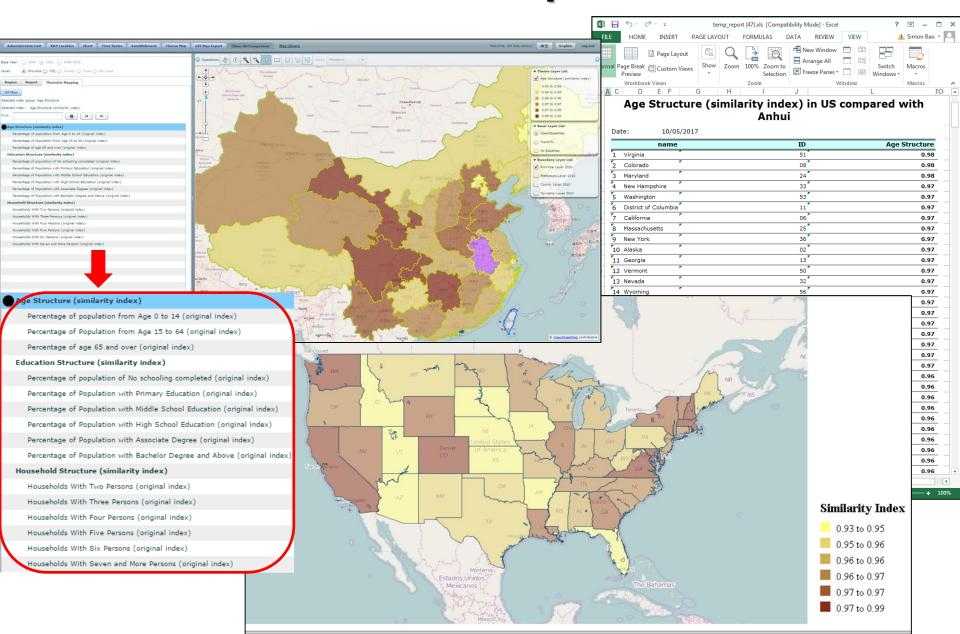
X & Y Location



Time Series => Panel Data



China-US Comparison



http://china-data-online.com

Contact

China Data Institute

office@chinadatacenter.net

(734)680-3943